7th Session of the United Nations Committee of Experts on GGIM 2030 Agenda for Sustainable Development

# Where is the Data?



Carmelle J. Terborgh, Ph.D. Nonprofit and Global Organizations



THE SCIENCE OF WHERE™

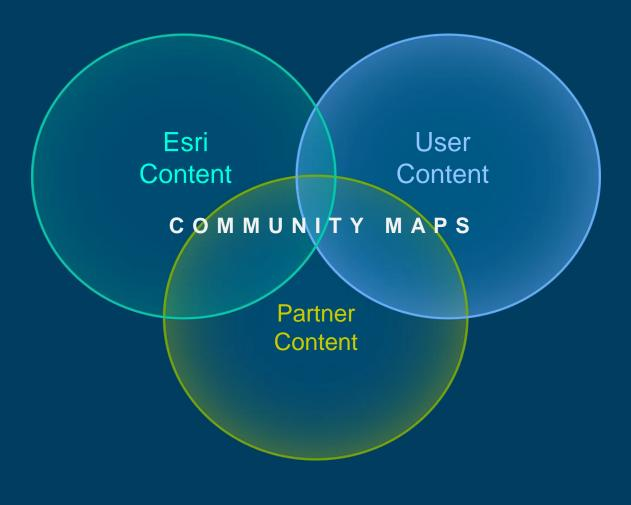
## Living Atlas of the World

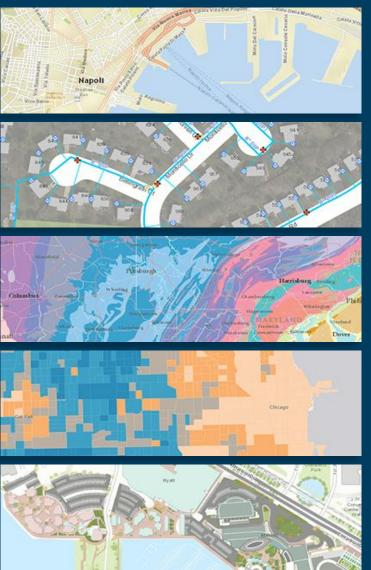
Maps and Layers from Esri and Thousands of Contributors



#### Living Atlas Content is Published by Esri, Users, and Partners

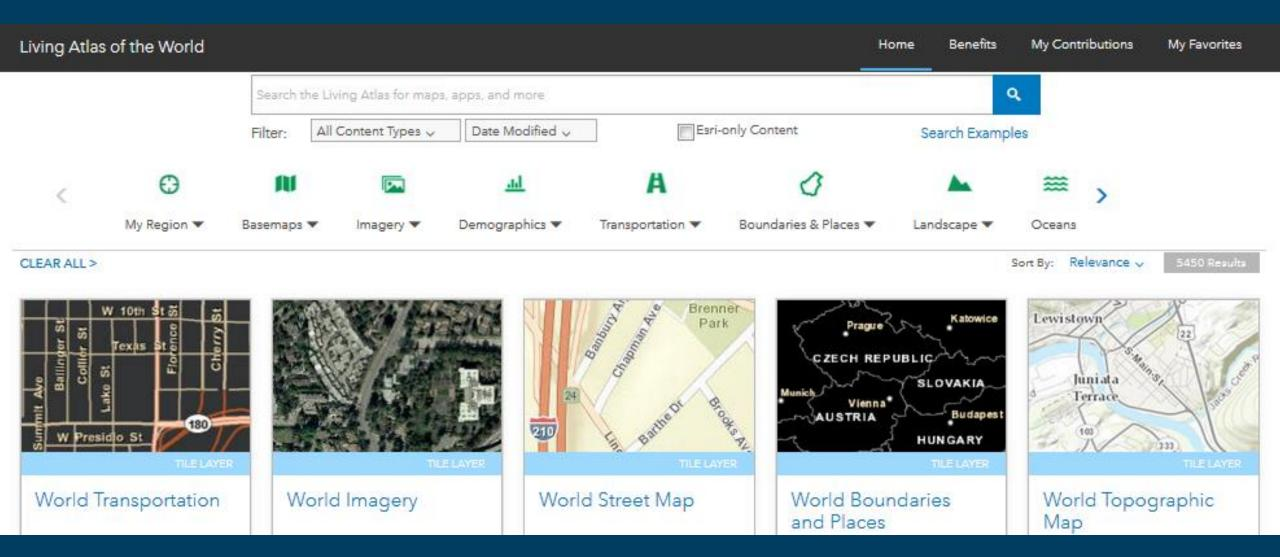
Built by the ArcGIS Community and Curated by Esri





# **Esri Content**






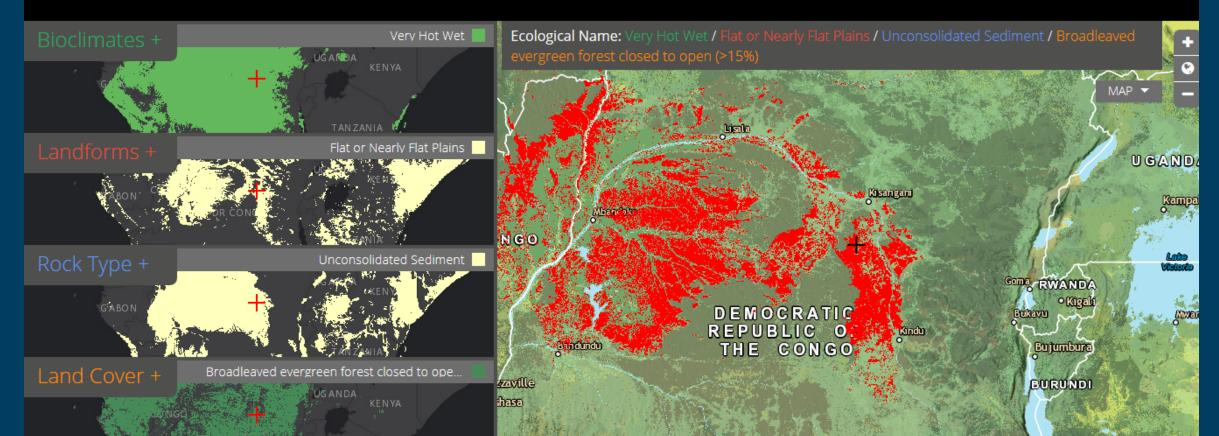
livingatlas.arcgis.com

### Global Ecological Land Units – partnership of AAG, USGS and Esri

#### Explore the Ecological Tapestry of the World





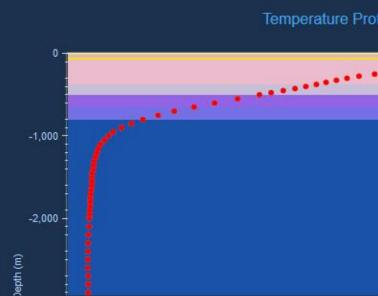


ecoexplorer.arcgis.com/eco

## Ecological Marine Units – partnership of USGS, GEO, and Esri

#### **Ecological Marine Unit Explorer**





Volume: <b>0.85%</b>		Shallow, Warm, Normal Salinity, Moderate Oxygen, Low Nitrate, Low Phosphate, Low Silicate								
	Temperature	Salinity	Dissolved O <sub>2</sub>	Nitrate	Phosphate	Silicate	Thickness	Depth		
Minimum	18.78	34.73	1.76	0.00	0.01	0.25				
Maximum	29.54	36.26	5.51	15.01	1.40	17.58				

EMU	Depth (m)	Thickness (m)				
24	0	60				
21	-60	315				
11	-375	125				
26	-500	150				
10	-650	150				

#### livingatlas.arcgis.com/emu

esri



# **Understanding Precedes Action**





#### urbanobservatory.org

#### Every community has aspirations for the what they want to become



#### Those aspirations get translated into actionable, real-world initiatives



Implemen Performan Manageme	ce Reduce Traffic		Create More Affordable Housing		Reduce Homelessness		Reduce Air Pollution				
Increase Recreation Opportunities		n	Improve Water Conservation		Increase Access to Healthcare		0	Create Job Availability			
	Improve Emergency Response Times			lse Less Energy	Encourage Startups		Improve Earthquake Preparedness				

#### **Connecting Everyone – Leave No One Behind**

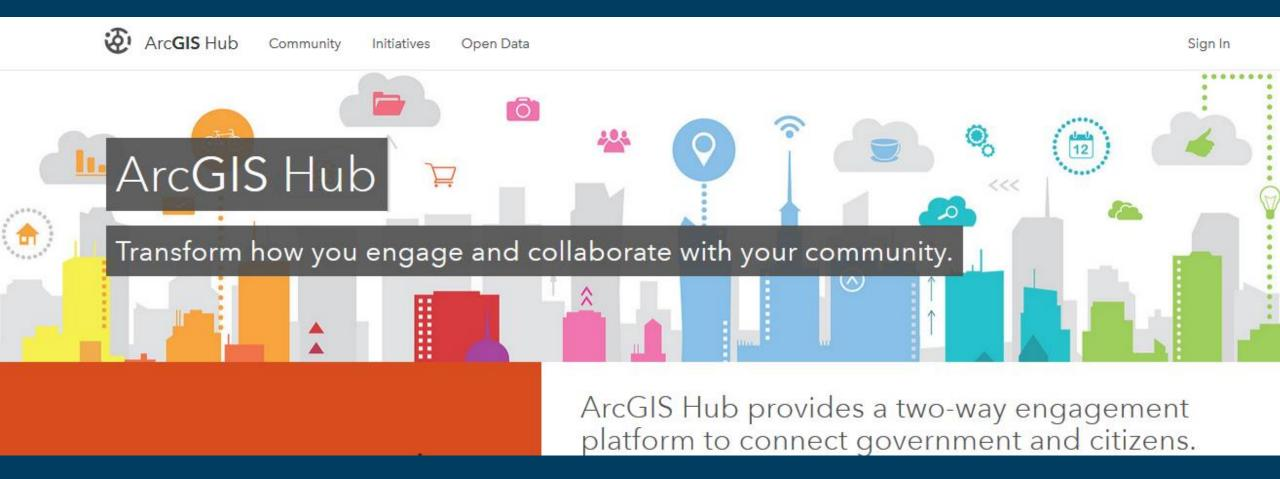


#### **A Collaborative System for Sustainable Development**

Connecting Individuals and Organizations to a Network of Organizations

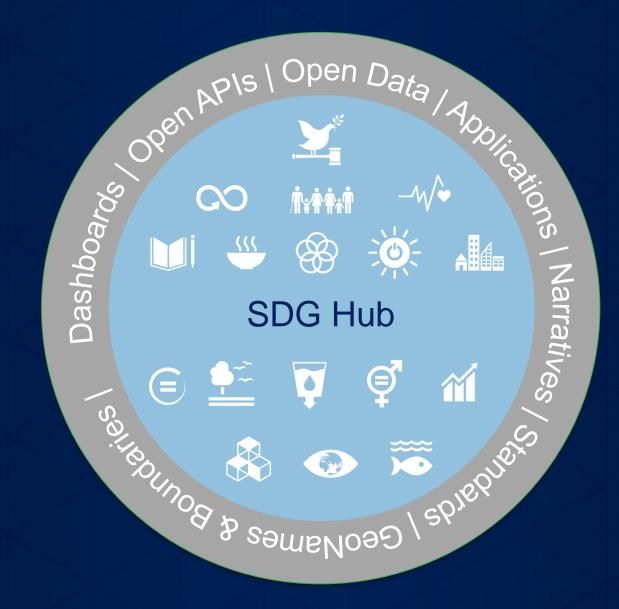


#### **ArcGIS Hub – an engagement platform for the SDGs**

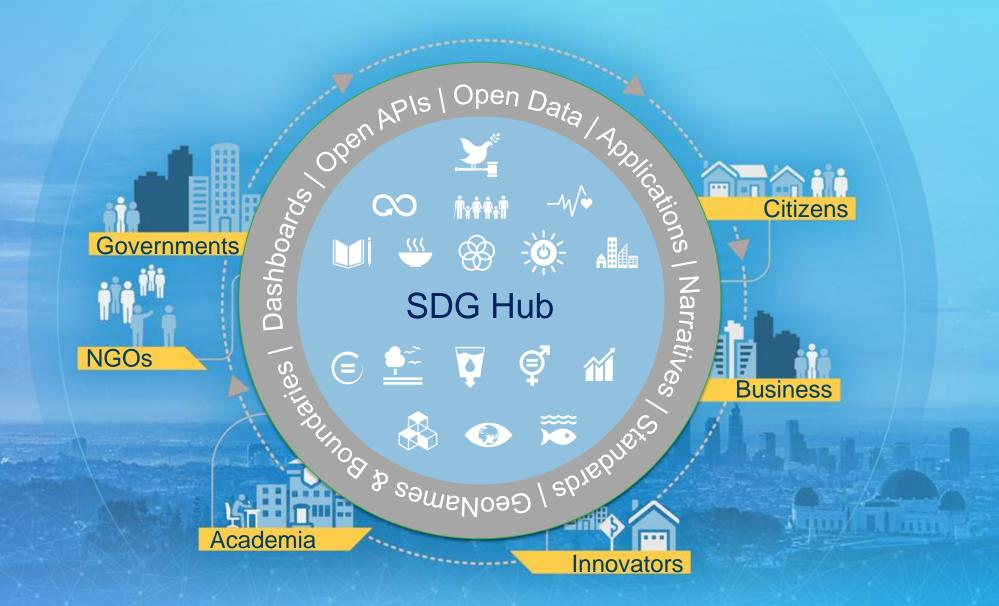


hub.arcgis.com

## **SDG Hub**



#### **SDG Hub**



#### SDG Goals, Targets and Data Indicators





















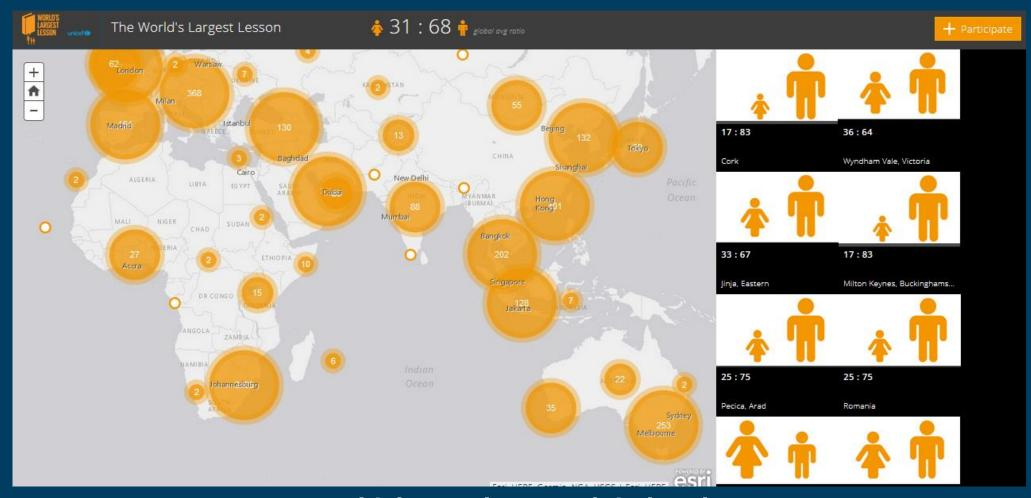
#### **SDG Goals, Targets and Data Indicators**







# World's Largest Lesson – Project Everyone, UNICEF, UNESCO and Esri SDG 5: Gender Equality #FromWhereIStand map



worldslargestlesson.globalgoals.org

#### Does the Data exist to Achieve your Goal(s)?



borgh\_DRG Nostwell\_DRG AdminGC Bohorquez\_DRC femandez\_DRC Applebum\_DRC Tran\_DRC Crespo.

